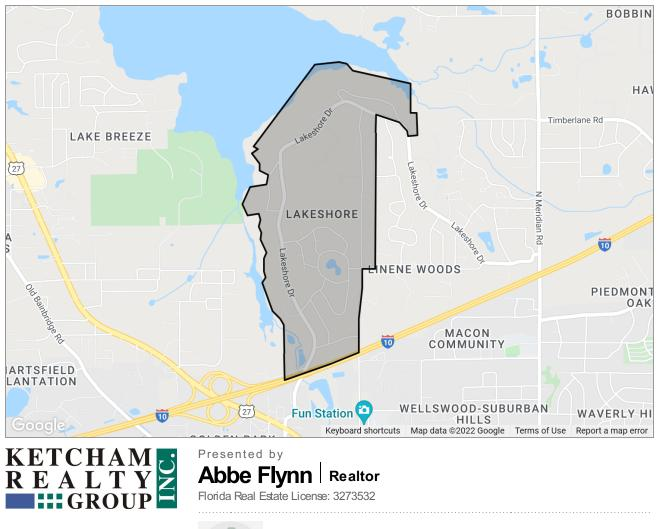


#### NEIGHBORHOOD REPORT

# Lakeshore in Leon County, FL





Work: (850) 203-0209 | Mobile: (850) 203-0209

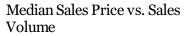
Main: abbe@LivingInTallahassee.com Agent: https://livingintallahassee.com/

Ketcham Realty Group 1203 Thomasville Road Tallahassee, FL 32303



## Neighborhood: Housing Stats and Charts

	Lakeshore	Leon County	Florida	USA
Median Estimated Home Value	\$346K	\$253K	\$344K	\$307K
Estimated Home Value 12-Month Change	+18.5%	+10.7%	+23.9%	+20.7%
Median List Price	\$963K	\$275K	\$365K	\$130K
List Price 1-Month Change	-1.3%	+1.9%	+1.6%	-4.1%
List Price 12-Month Change	+156.7%	+12.2%	+21.1%	+3.6%
Median Home Age	46	36	35	42
Dwn	100%	53%	65%	64%
Rent	0%	47%	35%	36%
\$ Value of All Buildings for which Permits Were Issued	_	\$297M	\$36.9B	\$307B
% Change in Permits for All Buildings	_	+15%	+15%	+13%
% Change in \$ Value for All Buildings	_	0%	+11%	+10%



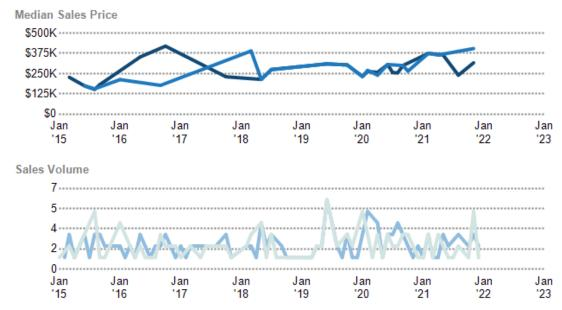
This chart compares the price trend and sales volume for homes in an area. Home prices typically follow sales volume, with a time lag, since sales activity is the driver behind price movements.

Data Source: Public records and listings data

Update Frequency: Monthly

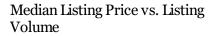
Median Sales Price Public Records
Median Sales Price Listings
Sales Volume Public Records
Sales Volume

Listings









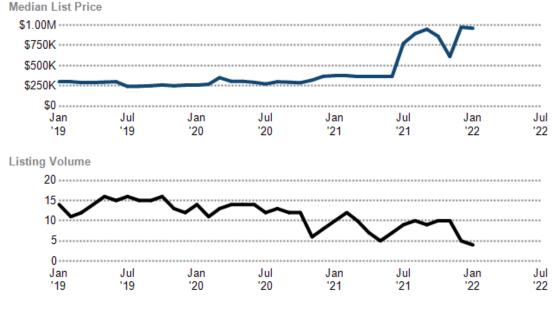
TRS CAPITAL AREA TECHNOLOGY & REALTOR® SERVICES

This chart compares the listing price and listing volume for homes in an area. Listing prices often follow listing volume, with a time lag, because supply can drive price movements.

Data Source: On- and off-market listings sources

Update Frequency: Monthly

Median List Price



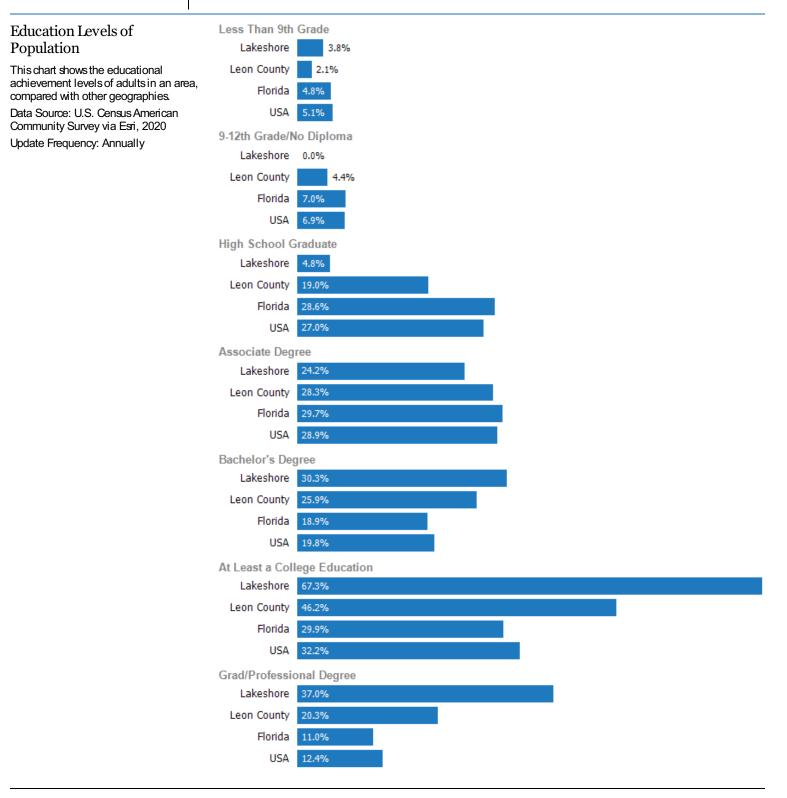


## Neighborhood: People Stats and Charts

	Lakeshore	Leon County	Florida	USA
Population	747	290K	20.9M	325M
Population Density per Sq Mi	863	435	390	-
Population Change since 2010	+27.6%	+6.8%	+13%	+7.7%
Median Age	58	31	42	38
Male / Female Ratio	46%	47%	49%	49%



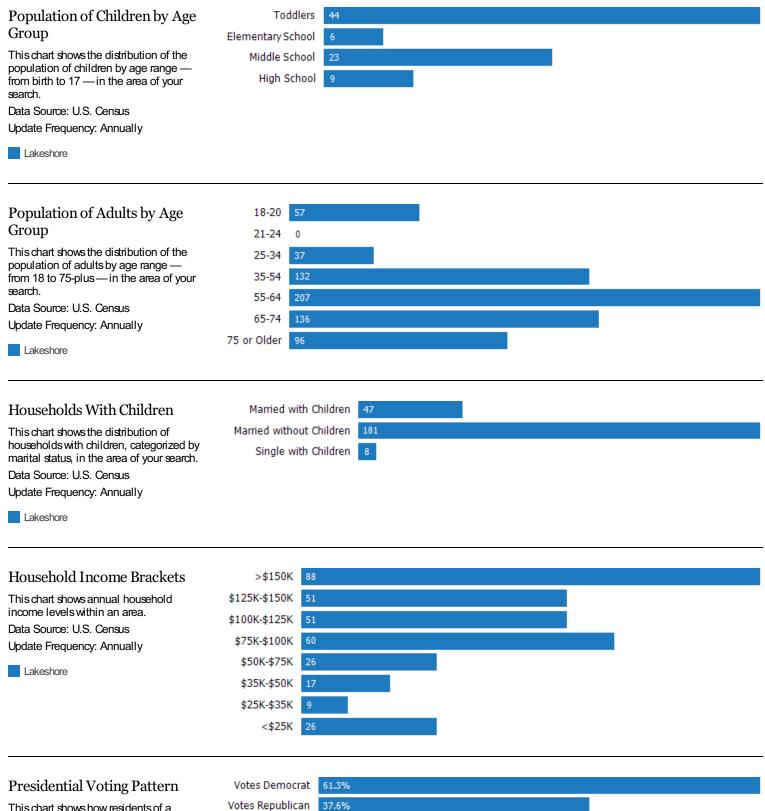
ATRS CAPITAL AREA TECHNOLOGY & REALTOR® SERVICES







#### Neighborhood Report



This chart shows how residents of a county voted in the 2020 presidential election.

Data Source: USElectionAtlas.org Update Frequency: Quadrennially

🔕 RPR

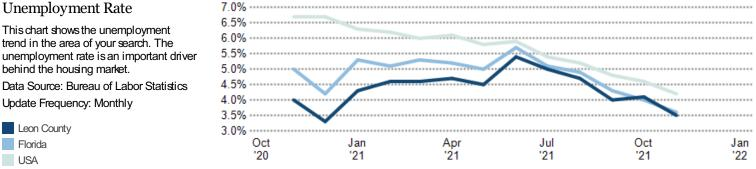
合

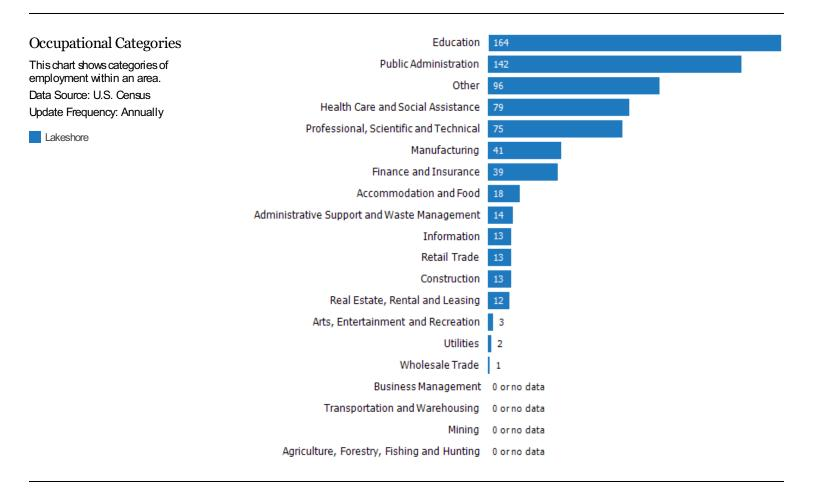
## Neighborhood: Economic Stats and Charts

	Lakeshore	Leon County	Florida	USA
Income Per Capita	\$58,627	\$30,586	\$31,619	\$34,103
Median Household Income	\$111,071	\$53,106	\$55,660	\$62,843
Unemployment Rate	_	3.5%	3.6%	4.2%
Unemployment Number	_	5.54K	386K	-
Employment Number	_	152K	10.3M	-
Labor Force Number	_	158K	10.6M	-

#### **Unemployment Rate**

CATRS CAPITAL AREA TECHNOLOGY & REALTOR® SERVICES





合



## Neighborhood: Quality of Life Stats and Charts

Quality of Life in -

	Lakeshore	Leon County	Florida	USA
Elevation (in feet)	1,624	1,623	_	_
Annual Rainfall (in inches)	60	60	56.39	_
Annual Snowfall (in inches)	0	0.03	0.06	_
Days of Full Sun (per year)	98	98	98	_
Travel Time to Work (in minutes)	28	21	28	27
Water Quality - Health Violations	-	-	_	_
Water Quality - Monitoring and Report Violations	-	-	_	_
Superfund Sites	0	0	91	2,417
Brownfield Sites	No	Yes	Yes	Yes

Average Commute Time	<15 Minutes	22.1%	
This chart shows average commute times	15-30 Minutes	55.2%	
to work, in minutes, by percentage of an area's population.	30-45 Minutes	12.8%	
Data Source: U.S. Census	45-60 Minutes	3.1%	
Update Frequency: Annually	>1 Hour	6.7%	
Lakeshore			

How People Get to Work	Drive/Carpool/Motorcycle	389
This chart shows the types of transportation that residents of the area you searched use for their commute.	Work at Home	26
	Public Transit	15
Data Source: U.S. Census	Walk	0
Update Frequency: Annually	Bicycle	0
Average Monthly Temperature	Avg. January Min. Temp	36
	Avg. January Max. Temp	65

This chart shows average temperatures in the area you searched. Data Source: NOAA Update Frequency: Annually

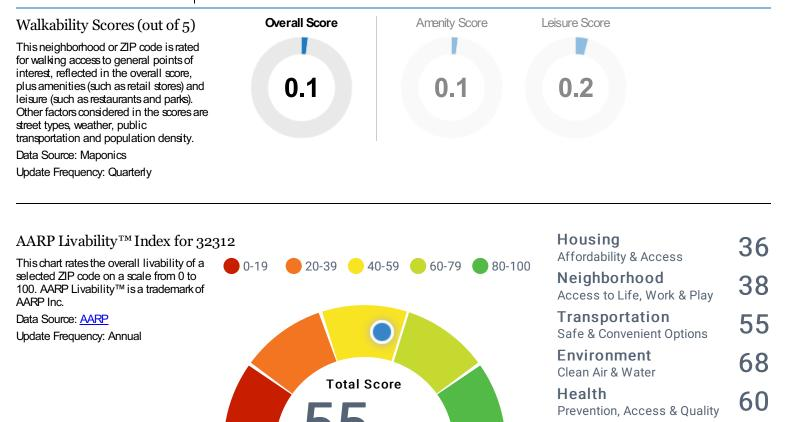
Avg. July Min. Temp

Avg. July Max. Temp





### Neighborhood Report



00

1

A score over 50 is above average



Engagement

Opportunity

Civic & Social Involvement

Inclusion & Possibilities

75

56

#### About RPR (Realtors Property Resource)

- Realtors Property Resource<sup>®</sup> is a wholly owned subsidiary of the National Association REALTORS<sup>®</sup>.
- RPR offers comprehensive data including a nationwide database of 164 million properties – as well as powerful analytics and dynamic reports exclusively for members of the NAR.
- RPR's focus is giving residential and commercial real estate practitioners, brokers, and MLS and Association staff the tools they need to serve their clients.
- This report has been provided to you by a member of the NAR.

### About RPR's Data

CATRS CAPITAL AREA TECHNOLOGY & REALTOR® SERVICES

RPR generates and compiles real estate and other data from a vast array of sources. The data contained in your report includes some or all of the following:

- Listing data from our partner MLSs and CIEs, and related calculations, like estimated value for a property or median sales price for a local market.
- **Public records data** including tax, assessment, and deed information. Foreclosure and distressed data from public records.
- Market conditions and forecasts based on listing and public records data.
- **Census and employment data** from the U.S. Census and the U.S. Bureau of Labor Statistics.
- **Demographics and trends data** from Esri. The data in commercial and economic reports includes Tapestry Segmentation, which classifies U.S. residential neighborhoods into unique market segments based on socioeconomic and demographic characteristics.
- **Business data** including consumer expenditures, commercial market potential, retail marketplace, SIC and NAICS business information, and banking potential data from Esri.
- School data and reviews from Niche.
- Specialty data sets such as walkability scores, traffic counts and flood zones.

## **Update Frequency**

- Listings and public records data are updated on a continuous basis.
- Charts and statistics calculated from listing and public records data are refreshed monthly.
- Other data sets range from daily to annual updates.

#### Learn more

For more information about RPR, please visit RPR's public website: https://blog.narrpr.com



合







