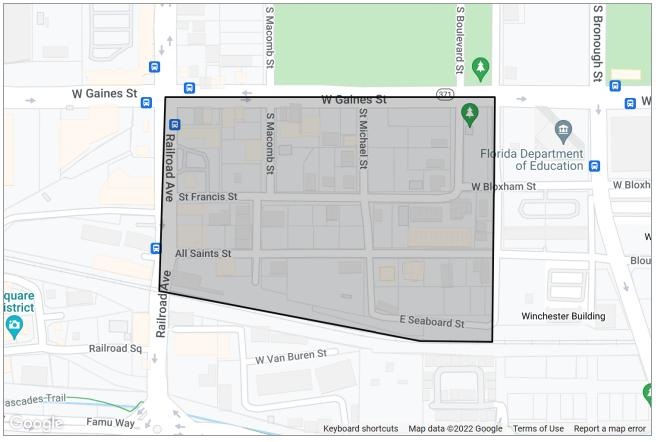


NEIGHBORHOOD REPORT

All Saints in Tallahassee, FL





Presented by **Abbe Flynn** Realtor Florida Real Estate License: 3273532



Work: (850) 203-0209 | Mobile: (850) 203-0209

Main: abbe@LivingInTallahassee.com Agent: https://livingintallahassee.com/

Ketcham Realty Group 1203 Thomasville Road Tallahassee, FL 32303





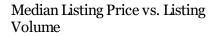
Neighborhood: Housing Stats and Charts

	All Saints	Tallahassee	Leon County	Florida	USA
Median Estimated Home Value	\$266K	\$257K	\$257K	\$350K	\$313K
Estimated Home Value 12-Month Change	+1.5%	+11%	+11%	+23.2%	+20.9%
Median List Price	_	\$275K	\$275K	\$365K	\$130K
List Price 1-Month Change	_	+1.9%	+1.9%	+1.6%	-4.1%
List Price 12-Month Change	_	+12.2%	+12.2%	+21.1%	+3.6%
Median Home Age	16	36	36	35	42
Own	1%	40%	53%	65%	64%
Rent	99%	60%	47%	35%	36%
\$ Value of All Buildings for which Permits Were Issued	_	_	\$297M	\$36.9B	\$307B
% Change in Permits for All Buildings	_	-	+15%	+15%	+13%
% Change in \$ Value for All Buildings	_	_	0%	+11%	+10%

Median Sales Price vs. Sales Volume	Median Sales F \$300K······								
This chart compares the price trend and sales volume for homes in an area. Home prices typically follow sales	\$225K ·····								
	\$150K								
volume, with a time lag, since sales	\$75K								
activity is the driver behind price movements.	\$0 Jan	Jan	Jan	Ja		an	Jan	Jan	Jan
Data Source: Public records and listings data	'16	'17	'18	'19		20	'21	'22	'23
Update Frequency: Monthly	Sales Volume								
Median Sales Price Public Records	_								
Median Sales Price Listings	3	·····		A	N		N	^	
Sales Volume Public Records	1- <u></u> 0								
Sales Volume Listings	Jan '15	Jan '16	Jan '17	Jan '18	Jan '19	Jan '20	Jan '21	Jan '22	Jan '23





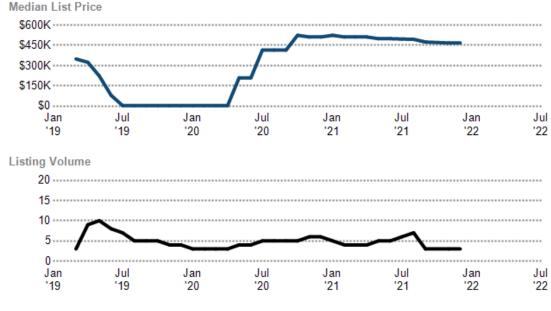


This chart compares the listing price and listing volume for homes in an area. Listing prices often follow listing volume, with a time lag, because supply can drive price movements.

Data Source: On- and off-market listings sources

Update Frequency: Monthly







仓

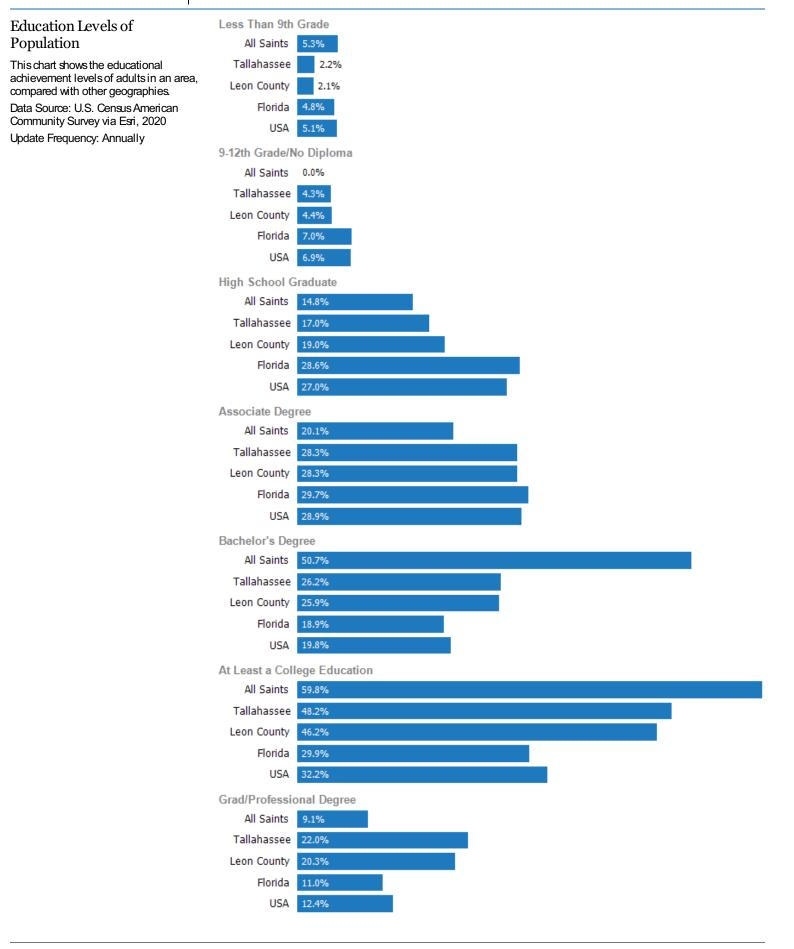
Neighborhood: People Stats and Charts

	All Saints	Tallahassee	Leon County	Florida	USA
Population	897	191K	290K	20.9M	325M
Population Density per Sq Mi	4.22K	1.91K	435	390	_
Population Change since 2010	+7.6%	+6.3%	+6.8%	+13%	+7.7%
Median Age	21	27	31	42	38
Male / Female Ratio	37%	47%	47%	49%	49%





Neighborhood Report





Population of Children by Age	Toddlers	0	
Group	Elementary School	0	
This chart shows the distribution of the	Middle School	0	
population of children by age range — from birth to 17 — in the area of your search.	High School	1	
Data Source: U.S. Census			
Update Frequency: Annually			
All Saints			
Population of Adults by Age	18-20 437		
Group	21-24 250		
This chart shows the distribution of the	25-34 133		
population of adults by age range — from 18 to 75-plus — in the area of your	35-54 37		
search.	55-64 23	-	
Data Source: U.S. Census	65-74 16		
Update Frequency: Annually	75 or Older 0	'	
All Saints	75 of older 0		
Household Income Brackets	>\$150K 3		
This chart shows annual household	\$125K-\$150K 0		
income levels within an area.	\$100K-\$125K 0		
Data Source: U.S. Census Update Frequency: Annually	\$75K-\$100K	11	
		10	
All Saints		9	
	\$25K-\$35K 39		
	<\$25K 304		
	423K 30-		
Presidential Voting Pattern	Votes Democrat	61.3%	
This chart shows how residents of a county voted in the 2020 presidential	Votes Republican	37.6%	

election. Data Source: USElectionAtlas.org

Update Frequency: Quadrennially

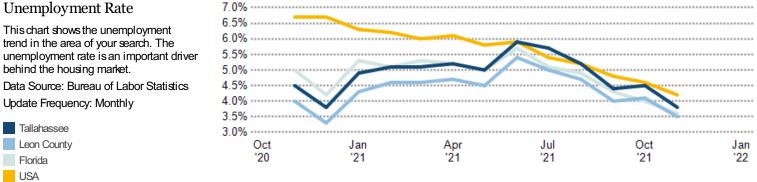


Neighborhood: Economic Stats and Charts

	All Saints	Tallahassee	Leon County	Florida	USA
Income Per Capita	\$13,550	\$27,677	\$30,586	\$31,619	\$34,103
Median Household Income	\$11,719	\$45,734	\$53,106	\$55,660	\$62,843
Unemployment Rate	-	3.8%	3.5%	3.6%	4.2%
Unemployment Number	-	3.99K	5.54K	386K	-
Employment Number	-	100K	152K	10.3M	-
Labor Force Number	-	104K	158K	10.6M	_

Unemployment Rate

CATRS CAPITAL AREA TECHNOLOGY & REALTOR® SERVICES



Occupational Categories	Accommodation and Food	14
This chart shows categories of employment within an area.	Professional, Scientific and Technical	7
	Retail Trade	6
Data Source: U.S. Census Update Frequency: Annually	Education	5
_	Arts, Entertainment and Recreation	4
All Saints	Other	3
	Public Administration	1
	Wholesale Trade	1
	Finance and Insurance	1
	Administrative Support and Waste Management	
	Health Care and Social Assistance	
	Real Estate, Rental and Leasing	0 orno data
	Business Management	
	Information	
	Utilities	0 or no data
	Transportation and Warehousing	0 or no data
	Manufacturing	
	-	0 orno data
	Construction	
	Mining	0 orno data
	Agriculture, Forestry, Fishing and Hunting	0 orno data

仓

Neighborhood: Quality of Life Stats and Charts

Quality of Life in -

	All Saints	Tallahassee	Leon County	Florida	USA
Elevation (in feet)	1,624	1,624	1,623	_	_
Annual Rainfall (in inches)	60	60	60	56.39	_
Annual Snowfall (in inches)	0	0	0.03	0.06	_
Days of Full Sun (per year)	98	98	98	98	_
Travel Time to Work (in minutes)	_	19	21	28	27
Water Quality - Health Violations	_	-	-	_	_
Water Quality - Monitoring and Report Violations	_	_	-	_	_
Superfund Sites	0	0	0	91	2,417
Brownfield Sites	Yes	Yes	Yes	Yes	Yes

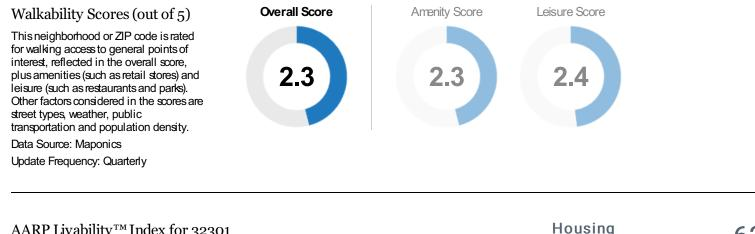
Average Commute Time	<15 Minutes	53.4%
This chart shows average commute times	15-30 Minutes	39.1%
to work, in minutes, by percentage of an area's population.	30-45 Minutes	
Data Source: U.S. Census	45-60 Minutes	1.0%
Update Frequency: Annually	>1 Hour	4.2%
All Saints		

How People Get to Work	Drive/Carpool/Motorcycle	186
now reopie Get to Work	brive, carpool/Motorcycle	100
This chart shows the types of transportation that residents of the area you searched use for their commute.	Work at Home	48
	Walk	46
Data Source: U.S. Census	Public Transit	33
Update Frequency: Annually	Bicycle	0
Average Monthly	Avg. January Min. Temp	36
Temperature	Avg. January Max. Temp	65
This chart shows average temperatures in the area you searched. Data Source: NOAA	Avg. July Min. Temp	70
	Avg. July Max. Temp	95
Update Frequency: Annually		





Neighborhood Report







About RPR (Realtors Property Resource)

- Realtors Property Resource[®] is a wholly owned subsidiary of the National Association REALTORS[®].
- RPR offers comprehensive data including a nationwide database of 164 million properties – as well as powerful analytics and dynamic reports exclusively for members of the NAR.
- RPR's focus is giving residential and commercial real estate practitioners, brokers, and MLS and Association staff the tools they need to serve their clients.
- This report has been provided to you by a member of the NAR.

About RPR's Data

CATRS CAPITAL AREA TECHNOLOGY & REALTOR® SERVICES

RPR generates and compiles real estate and other data from a vast array of sources. The data contained in your report includes some or all of the following:

- Listing data from our partner MLSs and CIEs, and related calculations, like estimated value for a property or median sales price for a local market.
- **Public records data** including tax, assessment, and deed information. Foreclosure and distressed data from public records.
- Market conditions and forecasts based on listing and public records data.
- **Census and employment data** from the U.S. Census and the U.S. Bureau of Labor Statistics.
- **Demographics and trends data** from Esri. The data in commercial and economic reports includes Tapestry Segmentation, which classifies U.S. residential neighborhoods into unique market segments based on socioeconomic and demographic characteristics.
- **Business data** including consumer expenditures, commercial market potential, retail marketplace, SIC and NAICS business information, and banking potential data from Esri.
- School data and reviews from Niche.
- Specialty data sets such as walkability scores, traffic counts and flood zones.

Update Frequency

- Listings and public records data are updated on a continuous basis.
- Charts and statistics calculated from listing and public records data are refreshed monthly.
- Other data sets range from daily to annual updates.

Learn more

For more information about RPR, please visit RPR's public website: https://blog.narrpr.com



合







