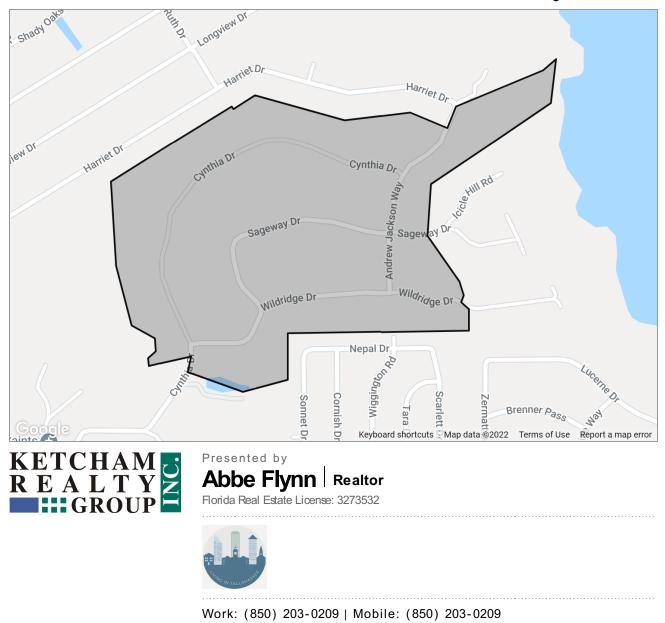


COMMERCIAL TRADE AREA REPORT

Greenwood Hills in Leon County, FL



Main: abbe@LivingInTallahassee.com Agent: https://livingintallahassee.com/

Ketcham Realty Group 1203 Thomasville Road

Tallahassee, FL 32303





Criteria Used for Analysis

Income:	Age:	Population Stats:
Median Household Income	Median Age	Total Population
\$78,383	39.5	213

Segmentation: 1st Dominant Segment In Style

Consumer Segmentation

Life Mode

 What are the people like that live in this area?
 GenXurban

 GenX in middle age; families with fewer kids and a mortgage

Urbani	zati	on
Where	do	peo

Where do people like this usually live? Metro Cities Affordable city life, including smaller metros, satellite cities

Top Tapestry Segments	In Style
% of Households	84 (100.0%)
Lifestyle Group	GenXurban
Urbanization Group	Metro Cities
Residence Type	Single Family
Household Type	Married Couples Without Kids
Average Household Size	2.33
Median Age	41.1
Diversity Index	36.9
Median Household Income	\$66,000
Median Net Worth	\$128,000
Median Home Value	\$214,000
Homeownership	68.8 %
Employment	Professional or Management
Education	College Degree
Preferred Activities	Support arts, concerts, theaters, museums . Use coupons, mobile coupons.
Financial	Hold retirement savings, insurance policies
Media	Carry, use smartphones
Vehicle	Own late-model SUVs or trucks





Trade Area Report

About this segment In Style

Thisisthe

#1 dominant segment for this area 100.0% of households fall

into this segment

In this area

In the United States

```
2.2%
```

of households fall into this segment

An overview of who makes up this segment across the United States

Who We Are

In Style denizens embrace an urbane lifestyle that includes support of the arts, travel and extensive reading. They are connected and make full use of the advantages of mobile devices. Professional couples or single households without children, they have the time to focus on their homes and their interests. The population is slightly older and already planning for their retirement.

Our Neighborhood

- City dwellers of large metropolitan areas.
- Married couples, primarily with no children or single households; average household size at 2.33.
- Home ownership average at 69%; more than half, 51%, mortgaged.
- Primarily single-family homes, in older neighborhoods (built before 1980), with a mix of town homes and smaller (5-19 units) apartment buildings.
- Median home value at \$213,500.
- Vacant housing units at 8.8%.

Socioeconomic Traits

- College educated: 46% are graduates; 75% with some college education.
- Low unemployment is at 5.6%; higher labor force participation rate is at 68% with proportionately more two-worker households.
- Median household income of \$65,600 reveals an affluent market with income supplemented by investments and a substantial net worth.
- Connected and knowledgeable, they carry smartphones and use many of the features.
- Attentive to price, they use coupons, especially mobile coupons.

Market Profile

- Partial to late model SUVs or trucks.
- Homes integral part of their style; invest in home remodeling/maintenance, DIY or contractors; housekeeping hired.
- Prefer organic foods, including growing their own vegetables.
- Financially active, from a variety of investments to home equity lines of credit.
- Meticulous planners, both well insured and well invested in retirement savings.
- Generous with support of various charities and causes.
- Actively support the arts, theater, concerts and museums.

The demographic segmentation show n here can help you understand the lifestyles and life stages of consumers in a market. Data provider Esri classifies U.S. residential neighborhoods into 67 unique market segments based on socioeconomic and demographic characteristics. Data Source: Esri 2020. Update Frequency: Annually.





CATRS CAPITAL AREA TECHNOLOGY & REALTOR® SERVICES

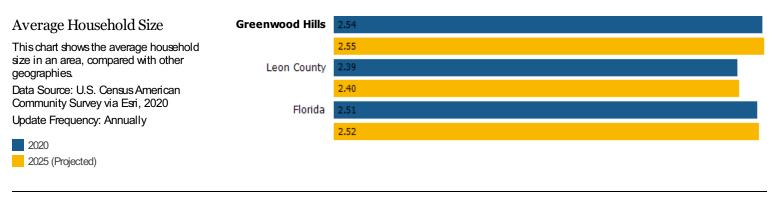
Greenwood Hills in Leon County, FL: Population Comparison

		r
Total Population	Greenwood Hills	213
This chart shows the total population in an area, compared with other geographies.	Leon County	219 294,288
Data Source: U.S. Census American Community Survey via Esri, 2020	et a stata	306,980
Update Frequency: Annually	Florida	21,165,619
2020 2025 (Projected)		22,655,619
Population Density	Greenwood Hills	1,213.7
This chart shows the number of people per square mile in an area, compared	Leon County	1,247.9 419.3
with other geographies. Data Source: U.S. Census American Community Survey via Esri, 2020	-	437.4
Update Frequency: Annually	Florida	360.9
2020 2025 (Projected)		
Population Change Since 2010	Greenwood Hills	4.41%
This chart shows the percentage change in area's population from 2010 to 2020, compared with other geographies	Leon County	2.82% 6.82%
Data Source: U.S. Census American Community Survey via Esri, 2020	Florida	4.31% 13.01%
Update Frequency: Annually		7.04%
2020 2025 (Projected)		
Total Daytime Population	Greenwood Hills	101
This chart shows the number of people	Leon County	313,682
who are present in an area during normal business hours, including workers, and compares that population to other geographies. Daytime population is in contrast to the "resident" population present during evening and nighttime hours.	Florida	20,971,606
Data Source: U.S. Census American Community Survey via Esri, 2020		
Update Frequency: Annually		
Greenwood Hills		



Greenwood Hills	575.5
Leon County	447.0
Florida	357.6
	Leon County

Greenwood Hills



Population Living in Family	Greenwood Hills	178
Households		183
This chart shows the percentage of an area's population that lives in a	Leon County	190,937
household with one or more individuals		198,892
related by birth, marriage or adoption, compared with other geographies.	Florida	16,320,904
Data Source: U.S. Census American Community Survey via Esri, 2020		17,458,736

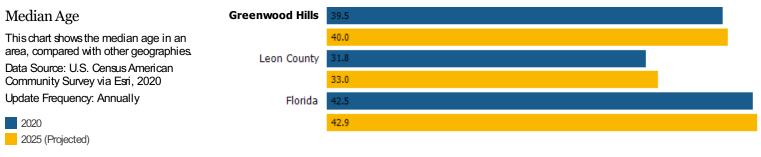
Update Frequency: Annually



Female / Male Ratio	Greenwood Hills	49.1%	50.9%
This chart shows the ratio of females to		48.9%	51.1%
males in an area, compared with other geographies.	Leon County	52.0%	48.0%
Data Source: U.S. Census American		52.0%	48.0%
Community Survey via Esri, 2020 Update Frequency: Annually	Florida	51.1%	48.9%
		51.1%	48.9%
Women 2020			
Men 2020			
Women 2025 (Projected)			
Men 2025 (Projected)			



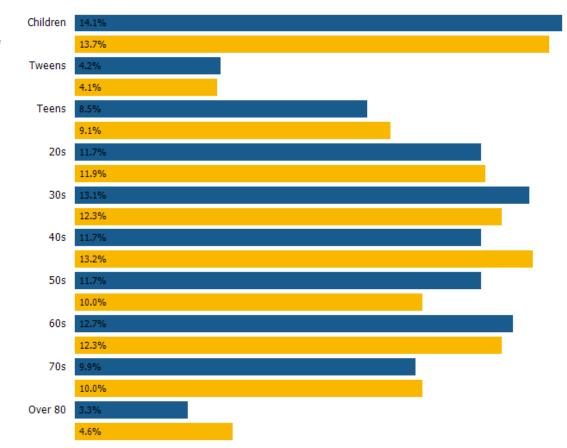
Greenwood Hills in Leon County, FL: Age Comparison



Population by Age This chart breaks down the population of an area by age group. Data Source: U.S. Census American Community Survey via Esi, 2020 Update Frequency: Annually 2020

CATRS & CAPITAL AREA TECHNOLOGY & REALTOR® SERVICES

2025 (Projected)





Greenwood Hills in Leon County, FL: Marital Status Comparison

	, i county, i		Status Comparison	
Married / Unmarried Adults	Greenwood Hills	45.3%	54.7%	
Ratio	Leon County	39.0%	61.0%	
This chart shows the ratio of married to unmarried adults in an area, compared with other geographies. Data Source: U.S. Census American Community Survey via Esri, 2020 Update Frequency: Annually	Florida	48.4%	51.6%	
Married Unmarried				
Married	Greenwood Hills	45.3%		
This chart shows the number of people in	Leon County	39.0%		
an area who are married, compared with other geographies.	Florida	48.4%		
Data Source: U.S. Census American Community Survey via Esri, 2020 Update Frequency: Annually				
Never Married	Greenwood Hills	41.2%		
This chart shows the number of people in an area who have never been married,	Leon County	47.1%		-
compared with other geographies.	Florida	31.9%		
Data Source: U.S. Census American Community Survey via Esri, 2020				
Update Frequency: Annually				
Widowed	Greenwood Hills	5.3%		
This chart shows the number of people in	Leon County	3.9%		
an area who are widowed, compared with other geographies.	Florida	6.8%		
Data Source: U.S. Census American Community Survey via Esri, 2020				
Update Frequency: Annually				
Divorced	Greenwood Hills	8.2%		
This chart shows the number of people in	Leon County	10.0%		
an area who are divorced, compared with other geographies.	Florida	13.0%		
Data Source: U.S. Census American Community Survey via Esri, 2020				
Update Frequency: Annually				

仓

CATRS CAPITAL AREA TECHNOLOGY & REALTOR® SERVICES

Greenwood Hills in Leon County, FL: Economic Comparison

Average Household Income	Greenwood Hills	\$106,305	
This chart shows the average household income in an area, compared with other geographies.	Leon County	\$124,459 \$77,837	
Data Source: U.S. Census American Community Survey via Esri, 2020	Florida	\$89,500 \$78,239	
Update Frequency: Annually 2020		\$89,536	
2025 (Projected)			
Median Household Income	Greenwood Hills	\$78,383	
This chart shows the median household income in an area, compared with other geographies.	Leon County	\$91,249 \$53,812	
Data Source: U.S. Census American Community Survey via Esri, 2020	Florida	\$61,026 \$54,192	
Update Frequency: Annually 2020		\$60,905	
2025 (Projected)			
2025 (Projected) Per Capita Income	Greenwood Hills	\$40,338	
Per Capita Income This chart shows per capita income in an area, compared with other geographies	Greenwood Hills	\$40,338 \$47,027 \$31,148	
Per Capita Income This chart shows per capita income in an		\$47,027 \$31,148 \$35,677	
Per Capita Income This chart shows per capita income in an area, compared with other geographies Data Source: U.S. Census American Community Survey via Esri, 2020	Leon County	\$47,027 \$31,148	
Per Capita Income This chart shows per capita income in an area, compared with other geographies Data Source: U.S. Census American Community Survey via Esri, 2020 Update Frequency: Annually	Leon County	\$47,027 \$31,148 \$35,677 \$30,650	
Per Capita Income This chart shows per capita income in an area, compared with other geographies Data Source: U.S. Census American Community Survey via Esri, 2020 Update Frequency: Annually	Leon County	\$47,027 \$31,148 \$35,677 \$30,650	
Per Capita Income This chart shows per capita income in an area, compared with other geographies Data Source: U.S. Census American Community Survey via Esri, 2020 Update Frequency: Annually 2020 2025 (Projected) Average Disposable Income This chart shows the average disposable income in an area, compared with other	Leon County Florida	\$47,027 \$31,148 \$35,677 \$30,650 \$34,957	
Per Capita Income This chart shows per capita income in an area, compared with other geographies Data Source: U.S. Census American Community Survey via Esri, 2020 Update Frequency: Annually 2020 2025 (Projected) Average Disposable Income This chart shows the average disposable	Leon County Florida Greenwood Hills Leon County	\$47,027 \$31,148 \$35,677 \$30,650 \$34,957 \$80,886 \$61,515	





Trade Area Report

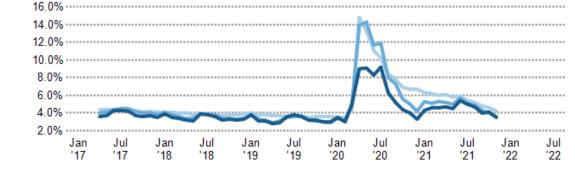
Unemployment Rate

This chart shows the unemployment trend in an area, compared with other geographies. Data Source: Bureau of Labor Statistics

via 3DL

Update Frequency: Monthly





Employment Count by	Public Administration	25
Industry	Health Care and Social Assistance	18
This chart shows industries in an area	Retail Trade	17
and the number of people employed in each category.	Education	14
Data Source: Bureau of Labor Statistics via Esri, 2020	Finance and Insurance	8
Update Frequency: Annually	Professional, Scientific and Technical	7
	Accommodation and Food	7
	Real Estate, Rental and Leasing	4
	Other	4
	Construction	4
	Arts, Entertainment and Recreation	2
	Information	2
	Transportation and Warehousing	2
	Administrative Support and Waste Management	1
	Utilities	1
	Manufacturing	1
	Mining	1
	Business Management	0 orno data
	Wholesale Trade	0 orno data
	Agriculture, Forestry, Fishing and Hunting	0 orno data



Greenwood Hills in Leon County, FL: Education Comparison

Greenwood Hills 4.2%

Leon County

Florida

Leon County 3.7%

Florida 4.1%

4.2%

6.6%

-	
Greenwood Hills	0.7%
Leon County	1.8%
Florida	4.5%
	Leon County

Some High School

This chart shows the percentage of people in an area whose highest educational achievement is some high school, without graduating or passing a high school GED test, compared with other geographies

ATRS CAPITAL AREA TECHNOLOGY & REALTOR® SERVICES

Data Source: U.S. Census American Community Survey via Esri, 2020

Update Frequency: Annually

High School GEDGreenwood Hills4.2%

This chart shows the percentage of people in an area whose highest educational achievement is passing a high school GED test, compared with other geographies.

Data Source: U.S. Census American Community Survey via Esri, 2020

Update Frequency: Annually

High School GraduateGreenwood Hills14.6%This chart shows the percentage of
people in an area whose highest
educational achievement is high school,
compared with other geographiesLeon County14.3%Data Source: U.S. Census American
Community Survey via Esri, 2020
Update Frequency: AnnuallyHorida24.6%

Some College

This chart shows the percentage of people in an area whose highest educational achievement is some college, without receiving a degree, compared with other geographies

Data Source: U.S. Census American Community Survey via Esri, 2020

Update Frequency: Annually







CATRS CAPITAL AREA TECHNOLO a REALTOR® SERVICES	GY
--	----

Trade Area Report

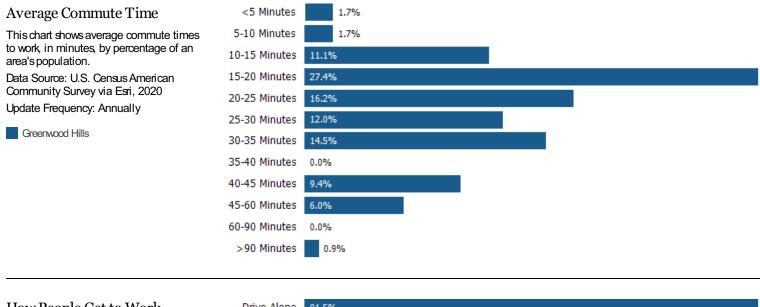
Associate Degree	Greenwood Hills	10.4%
This chart shows the percentage of people in an area whose highest educational achievement is an associate degree, compared with other geographies Data Source: U.S. Census American Community Survey via Esri, 2020 Update Frequency: Annually	Leon County Florida	9.9% 10.2%
Bachelor's Degree	Greenwood Hills	32.6%
This chart shows the percentage of people in an area whose highest educational achievement is a bachelor's degree, compared with other geographies Data Source: U.S. Census American Community Survey via Esi, 2020 Update Frequency: Annually	Leon County Florida	26.8% 19.3%
Grad/Professional Degree This chart shows the percentage of people in an area whose highest educational achievement is a graduate	Greenwood Hills Leon County Florida	20.1% 21.0% 11.0%

or professional degree, compared with other geographies. Data Source: U.S. Census American Community Survey via Esri, 2020

Update Frequency: Annually



Greenwood Hills in Leon County, FL: Commute Comparison



How People Get to Work

This chart shows the types of transportation that residents of the area you searched use for their commute, by percentage of an area's population. Data Source: U.S. Census American Community Survey via Esri, 2020 Update Frequency: Annually

CATRS CAPITAL AREA TECHNOLOGY & REALTOR® SERVICES

Drive Alone	91.5%
Carpool	6.8%
Other	2.6%
Work at Home	2.6%
Work at Home	2.6%

Greenwood Hills



CATRS CAPITAL AREA TECHNOLOGY & REALTOR® SERVICES

Greenwood Hills in Leon County, FL: Home Value Comparison

Median Estimated Home Value	Greenwood Hills	\$361,030
This chart displays property estimates for an area and a subject property, where one has been selected. Estimated home values are generated by a valuation model and are not formal appraisals. Data Source: Valuation calculations based on public records and MLS sources where licensed Update Frequency: Monthly	Leon County Florida	\$256,750 \$350,090
12 mo. Change in Median Estimated Home Value	Greenwood Hills Leon County	+17.4% +11.0%
This chart shows the 12-month change in the estimated value of all homes in this area, the county and the state. Estimated home values are generated by a valuation model and are not formal appraisals	Florida	+23.2%
Data Source: Valuation calculations based on public records and MLS sources where licensed Update Frequency: Monthly		
Median Listing Price	Leon County 💲	275,000
This chart displays the median listing price for homes in this area, the county and the state. Data Source: On- and off-market listings sources Update Frequency: Monthly	Florida \$3	364,900
12 mo. Change in Median Listing Price	· · · · ·	12.2% 21.1%
This chart displays the 12-month change in the median listing price of homes in this area, and compares it to the county and state.		
Data Source: On- and off-market listings sources Update Frequency: Monthly		
-r		



About RPR (Realtors Property Resource)

- Realtors Property Resource[®] is a wholly owned subsidiary of the National Association REALTORS[®].
- RPR offers comprehensive data including a nationwide database of 164 million properties – as well as powerful analytics and dynamic reports exclusively for members of the NAR.
- RPR's focus is giving residential and commercial real estate practitioners, brokers, and MLS and Association staff the tools they need to serve their clients.
- This report has been provided to you by a member of the NAR.

About RPR's Data

CATRS CAPITAL AREA TECHNOLOGY & REALTOR® SERVICES

RPR generates and compiles real estate and other data from a vast array of sources. The data contained in your report includes some or all of the following:

- Listing data from our partner MLSs and CIEs, and related calculations, like estimated value for a property or median sales price for a local market.
- **Public records data** including tax, assessment, and deed information. Foreclosure and distressed data from public records.
- Market conditions and forecasts based on listing and public records data.
- **Census and employment data** from the U.S. Census and the U.S. Bureau of Labor Statistics.
- **Demographics and trends data** from Esri. The data in commercial and economic reports includes Tapestry Segmentation, which classifies U.S. residential neighborhoods into unique market segments based on socioeconomic and demographic characteristics.
- **Business data** including consumer expenditures, commercial market potential, retail marketplace, SIC and NAICS business information, and banking potential data from Esri.
- School data and reviews from Niche.
- Specialty data sets such as walkability scores, traffic counts and flood zones.

Update Frequency

- Listings and public records data are updated on a continuous basis.
- Charts and statistics calculated from listing and public records data are refreshed monthly.
- Other data sets range from daily to annual updates.

Learn more

For more information about RPR, please visit RPR's public website: https://blog.narrpr.com





Estimated Val

Median List

lian Sale

e 12-Mont





