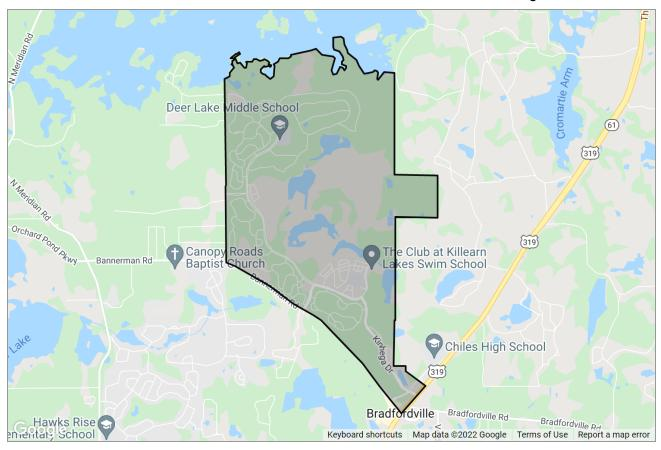


#### **NEIGHBORHOOD REPORT**

# Killearn Lakes in Leon County, FL





Presented by

### Abbe Flynn | Realtor

Florida Real Estate License: 3273532



Work: (850) 203-0209 | Mobile: (850) 203-0209

Main: abbe@LivingInTallahassee.com Agent: https://livingintallahassee.com/

Ketcham Realty Group 1203 Thomasville Road Tallahassee, FL 32303







## Neighborhood: Housing Stats and Charts

	Killearn Lakes	Leon County	Florida	USA
Median Estimated Home Value	\$321K	\$253K	\$344K	\$307K
Estimated Home Value 12-Month Change	+16.7%	+10.7%	+23.9%	+20.7%
Median List Price	\$349K	\$275K	\$365K	\$130K
List Price 1-Month Change	-4.3%	+1.9%	+1.6%	-4.1%
List Price 12-Month Change	-0.1%	+12.2%	+21.1%	+3.6%
Median Home Age	26	36	35	42
Own	84%	53%	65%	64%
Rent	16%	47%	35%	36%
\$ Value of All Buildings for which Permits Were Issued	<del>-</del>	\$297M	\$36.9B	\$307B
% Change in Permits for All Buildings	_	+15%	+15%	+13%
% Change in \$ Value for All Buildings	_	0%	+11%	+10%

#### Median Sales Price vs. Sales Volume

This chart compares the price trend and sales volume for homes in an area. Home prices typically follow sales volume, with a time lag, since sales activity is the driver behind price movements.

Data Source: Public records and listings

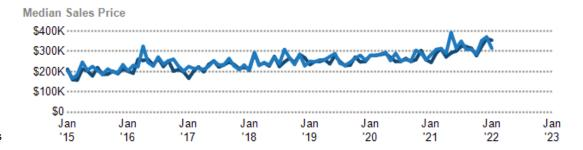
Update Frequency: Monthly

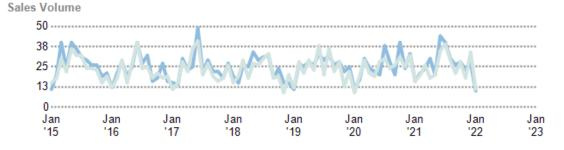
Median Sales Price Public Records

Median Sales Price Listings

Sales Volume
Public Records

Sales Volume Listings







## Median Listing Price vs. Listing Volume

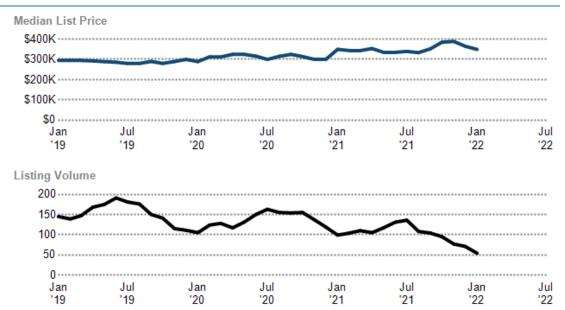
This chart compares the listing price and listing volume for homes in an area. Listing prices often follow listing volume, with a time lag, because supply can drive price movements.

Data Source: On- and off-market listings sources

Update Frequency: Monthly

Median List Price

Listing Volume







## Neighborhood: People Stats and Charts

	Killearn Lakes	Leon County	Florida	USA
Population	9.26K	290K	20.9M	325M
Population Density per Sq Mi	2.2K	435	390	_
Population Change since 2010	+7.4%	+6.8%	+13%	+7.7%
Median Age	38	31	42	38
Male / Female Ratio	47%	47%	49%	49%



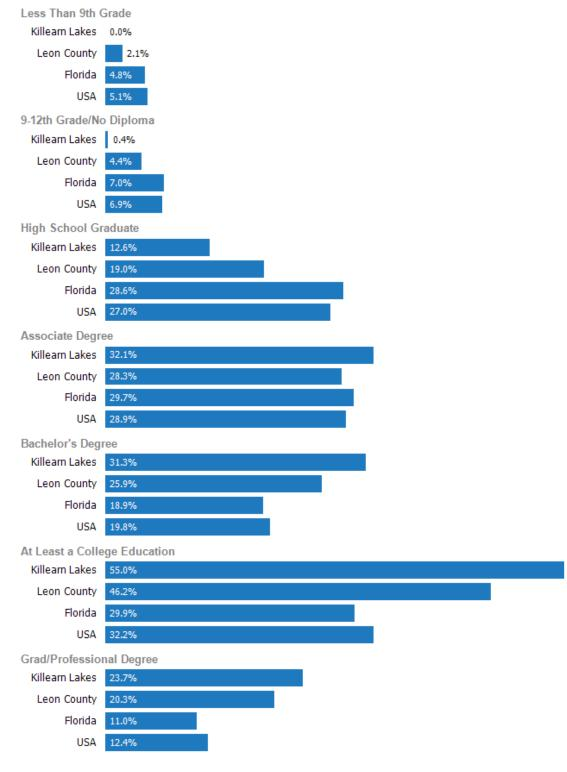


## Education Levels of Population

This chart shows the educational achievement levels of adults in an area, compared with other geographies.

Data Source: U.S. Census American Community Survey via Esri, 2020

Update Frequency: Annually







## Population of Children by Age Group

This chart shows the distribution of the population of children by age range — from birth to 17 — in the area of your search.

Data Source: U.S. Census Update Frequency: Annually

Killeam Lakes

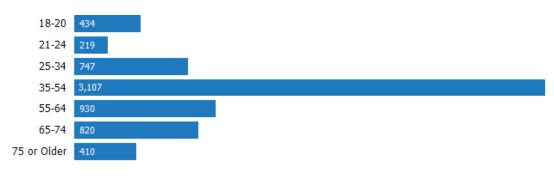


#### Population of Adults by Age Group

This chart shows the distribution of the population of adults by age range — from 18 to 75-plus — in the area of your search.

Data Source: U.S. Census Update Frequency: Annually

Killeam Lakes



#### Households With Children

This chart shows the distribution of households with children, categorized by marital status, in the area of your search.

Data Source: U.S. Census Update Frequency: Annually

Killeam Lakes



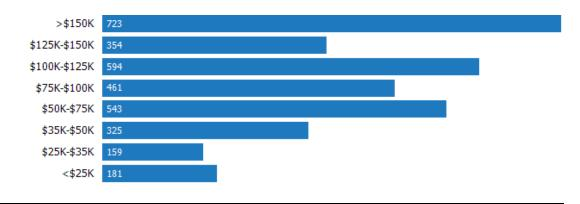
#### Household Income Brackets

This chart shows annual household income levels within an area.

Data Source: U.S. Census

Update Frequency: Annually

Killeam Lakes



#### Presidential Voting Pattern

This chart shows how residents of a county voted in the 2020 presidential election.

Data Source: USElectionAtlas.org Update Frequency: Quadrennially







## Neighborhood: Economic Stats and Charts

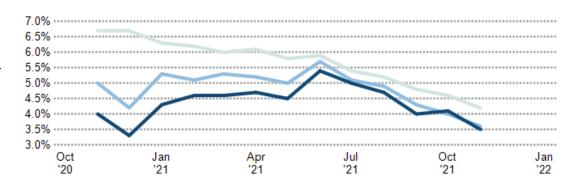
	Killearn Lakes	Leon County	Florida	USA
Income Per Capita	\$43,466	\$30,586	\$31,619	\$34,103
Median Household Income	\$100,042	\$53,106	\$55,660	\$62,843
Unemployment Rate	<del>-</del>	3.5%	3.6%	4.2%
Unemployment Number	<del>-</del>	5.54K	386K	_
Employment Number	<del>-</del>	152K	10.3M	_
Labor Force Number	<del>-</del>	158K	10.6M	_

#### **Unemployment Rate**

This chart shows the unemployment trend in the area of your search. The unemployment rate is an important driver behind the housing market.

Data Source: Bureau of Labor Statistics Update Frequency: Monthly



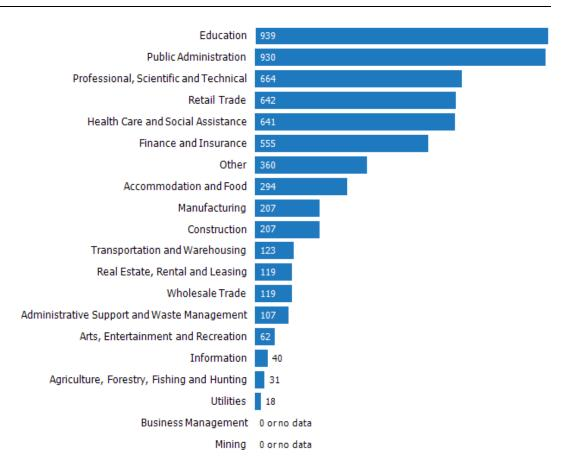


#### Occupational Categories

This chart shows categories of employment within an area.

Data Source: U.S. Census Update Frequency: Annually

Killeam Lakes







## Neighborhood: Quality of Life Stats and Charts

Quality of Life in -

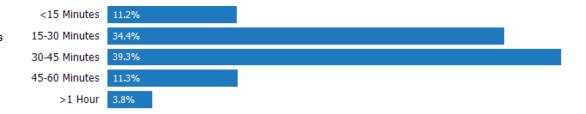
	Killearn Lakes	Leon County	Florida	USA
Elevation (in feet)	1,624	1,623	_	_
Annual Rainfall (in inches)	60	60	56.39	_
Annual Snowfall (in inches)	0	0.03	0.06	_
Days of Full Sun (per year)	98	98	98	_
Travel Time to Work (in minutes)	29	21	28	27
Water Quality - Health Violations	_	_	_	_
Water Quality - Monitoring and Report Violations	<del>-</del>	_	_	_
Superfund Sites	0	0	91	2,417
Brownfield Sites	No	Yes	Yes	Yes

#### Average Commute Time

This chart shows average commute times to work, in minutes, by percentage of an area's population.

Data Source: U.S. Census Update Frequency: Annually

Killearn Lakes



#### How People Get to Work

This chart shows the types of transportation that residents of the area you searched use for their commute.

Data Source: U.S. Census Update Frequency: Annually Drive/Carpool/Motorcycle Work at Home

Public Transit

Walk 0

Bicycle

#### Average Monthly Temperature

This chart shows average temperatures in the area you searched.

the area you searched.

Data Source: NOAA

Update Frequency: Annually



#### Walkability Scores (out of 5)

This neighborhood or ZIP code is rated for walking access to general points of interest, reflected in the overall score, plus amenities (such as retail stores) and leisure (such as restaurants and parks). Other factors considered in the scores are street types, weather, public transportation and population density.

Data Source: Maponics
Update Frequency: Quarterly







#### AARP Livability™ Index for 32312

This chart rates the overall livability of a selected ZIP code on a scale from 0 to 100. AARP Livability™ is a trademark of AARP Inc.

Data Source: <u>AARP</u> Update Frequency: Annual



<b>Housing</b> Affordability & Access	36
Neighborhood Access to Life, Work & Play	38
Transportation Safe & Convenient Options	55
<b>Environment</b> Clean Air & Water	68
<b>Health</b> Prevention, Access & Quality	60
Engagement	75

Civic & Social Involvement

Inclusion & Possibilities

Opportunity





### **About RPR** (Realtors Property Resource)

- Realtors Property Resource® is a wholly owned subsidiary of the National Association REALTORS®.
- RPR offers comprehensive data including a nationwide database of 164 million properties – as well as powerful analytics and dynamic reports exclusively for members of the NAR.
- RPR's focus is giving residential and commercial real estate practitioners, brokers, and MLS and Association staff the tools they need to serve their clients.
- This report has been provided to you by a member of the NAR.



### About RPR's Data

RPR generates and compiles real estate and other data from a vast array of sources. The data contained in your report includes some or all of the following:

- **Listing data** from our partner MLSs and CIEs, and related calculations, like estimated value for a property or median sales price for a local market.
- Public records data including tax, assessment, and deed information.
   Foreclosure and distressed data from public records.
- Market conditions and forecasts based on listing and public records data.
- Census and employment data from the U.S. Census and the U.S. Bureau of Labor Statistics.
- Demographics and trends data from Esri. The data in commercial and economic reports includes Tapestry Segmentation, which classifies U.S. residential neighborhoods into unique market segments based on socioeconomic and demographic characteristics.
- Business data including consumer expenditures, commercial market potential, retail marketplace, SIC and NAICS business information, and banking potential data from Esri.
- School data and reviews from Niche.
- Specialty data sets such as walkability scores, traffic counts and flood zones.

### **Update Frequency**

- Listings and public records data are updated on a continuous basis.
- Charts and statistics calculated from listing and public records data are refreshed monthly.
- Other data sets range from daily to annual updates.

### Learn more

For more information about RPR, please visit RPR's public website: https://blog.narrpr.com







